www.belararox.com.au ASX: BRX



7 April 2022

# First Diamond Drill Hole Intersects Visible Copper and Zinc Sulphides

#### **Key Highlights**

- First diamond drill hole at Belara has intersected visible copper and zinc sulphides
- Mineralisation targeted was an untested area 200m up dip from deeper historic drill intersections
- Results confirm continuity of the massive sulphide mineralisation closer to the surface (around 120m depth over a 7m downhole interval)
- Next Steps
  - Exploration activities are progressing well and a second RC rig is expected in late April
    to start infill resource drilling
  - The full HQ core will be used for metallurgical test work to support the updated Inferred
     Resource assays to be released after the metallurgy is completed for this hole

Belararox Ltd (ASX:BRX) (Belararox or the Company), an advanced mineral explorer focused on high value clean energy metals, is pleased to announce that following the IP and Gravity surveys, which delivered significant results, the first diamond drill hole completed from this round of exploration activities at the Belara Project in Central NSW (Belara) intersected massive sulphide mineralisation in a previously untested zone.

Importantly, the first diamond drill hole, located 200 metres up dip from deeper historic drilling, intersected visible copper and zinc sulphides and confirms continuity of the massive sulphide mineralisation closer to the surface (around 120m depth over a 7m downhole interval).

The resource and metallurgical drilling at Belara are intended to build upon historic results and determine the potential of the Belara Project to host commercial quantities of mineralisation.

#### Managing Director, Arvind Misra, commented:

"We have had an exciting start to our drilling campaign with the first hole drilled intersecting visible copper and zinc sulphides. The mineralised intersection is close to our targeted depth of 120m and more importantly, confirms continuity of the massive sulphide mineralisation.

"With the zinc price at an all-time high, BRX presents a unique and significant zinc and copper investment opportunity. These battery minerals are likely to remain in demand in the foreseeable future due to growth in electric vehicle and renewable energy markets."

Page 1 of 17 ASX: BRX



Figure 1. Zinc rich massive sulphide mineralisation at 132.6m.



 ${\it Figure~2.~Copper~rich~massive~sulphide~mineralisation~at~132.0m.}$ 

Page 2 of 17 ASX: BRX

#### **Resource and Metallurgical Drilling Update**

The Belara and Native Bee mine areas are the first high priority targets for resource drilling (Figure 3 and see <a href="www.belararox.com.au">www.belararox.com.au</a> for project details)<sup>1</sup>. A phased approach is being taken to the drilling of the Belara and Native Bee mine targets. Phase One aims to deliver the density of drill assay intersections to estimate an Inferred Resource that is compliant with JORC 2012 over the known area of mineralisation at the Belara and Native Bee mines (Figure 3). This will be followed by drilling focussed on expanding the resource estimated from the Phase One drilling, targeting the geophysical anomalies to the north of both resource areas and testing targets along strike, particularly the 1,300m long southern geophysical target described in the ASX announcement of 30 March, 2022 and other regional exploration targets.




Figure 3. Drill location plan of planned resource definition holes at the Belara and Native Bee mines compared to the historic holes.

Page 3 of 17 ASX: BRX

<sup>&</sup>lt;sup>1</sup> Exploration since 1960 and previously reported drilling results are described in detail in the Independent Geologists report in the prospectus, which is available at <a href="https://www.belararox.com.au">www.belararox.com.au</a>.

The Phase One resource drill plan comprises 32 holes for 5,439m, including three diamond drill holes for 533m, to collect samples for metallurgical and rock property test work (Figure 3). The metallurgical test work is an important part of the resource estimation as it will provide supporting information on the potential for eventual economic extraction as required under JORC 2012 guidelines.

The Phase One diamond metallurgy drilling started on Thursday 17 March, with the first hole BLDD001 completed to 149.5m down hole (Figure 4). The diamond drill rig has moved to the second metallurgy hole BLDD002, with 11m drilled to date. This hole has been abandoned due to the rods jamming and a new hole started (BLD002A) in a similar location.

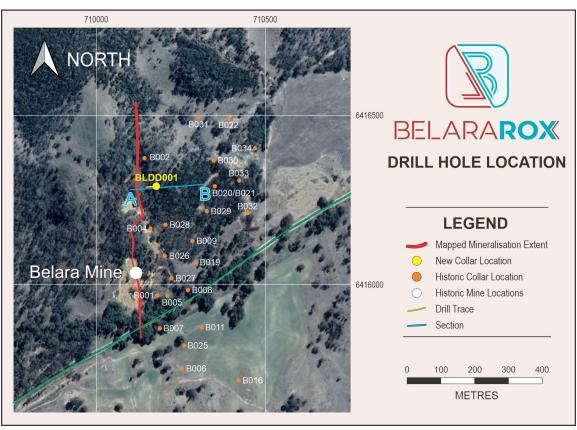


Figure 4. Drill collar location plan of drill collars at the Belara mine compared to interpreted massive sulphide mineralisation.

BLDD001 targeted the interpreted location of untested massive sulphide mineralisation 120m down hole, which is 200m up dip from deeper historic drill intersections including:

#### **B033**

16.5m at 2.39% Zn, 0.44 % Cu, 0.96 % Pb, 35.69 g/t Ag and 0.49 g/t Au for 5.80% Zn equivalent from 337.0m

#### **BO32**

- 9.0m at 0.12% Zn, 0.38 % Cu, 0.03 % Pb, 4.33 g/t Ag and 0.12 g/t Au for 1.46% Zn equivalent from 402.5m in BO32
- 4.5m at 0.02% Zn, 0.64 % Cu, 4.83 g/t Ag and 0.10 g/t Au for 2.04% Zn equivalent from 418.0m in BO32 listed in the ASX announcement of 24 February, 2022 (Figure 5).

Page 4 of 17 ASX: BRX

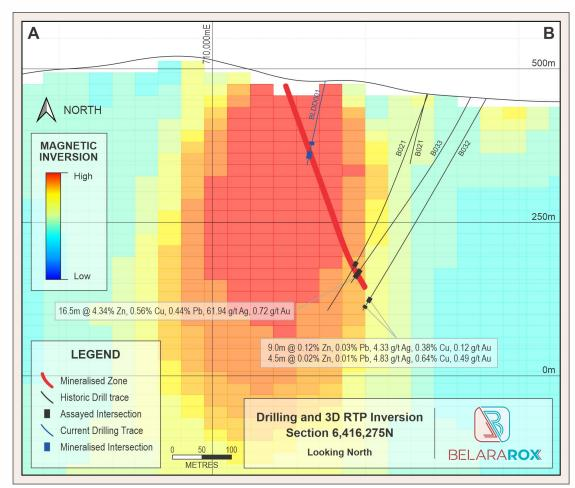


Figure 5. Visible sulphide logged in Hole BLDD001 compared to historic drilling, interpreted massive sulphide mineralisation and 3D RPT magnetic inversion.

BLDD001 intersected visible chalcopyrite (copper) and sphalerite (zinc) sulphides slightly deeper than the targeted depth from 129m to 137m (Figure 1 and Figure 2). A second zone of narrow disseminated sulphide was intersected from 111m and 113m. The mineralised intersections in BLDD001 confirms the geological interpretation of the continuity and location of the zinc, copper, lead, silver and gold bearing massive sulphide mineralisation used in the 2007 historical resource estimate.

#### **NEXT STEPS**

The full core will be used for metallurgical test work to support an updated Inferred Resource that will be estimated in accordance with the JORC Code (2012). Full assays will not be available until the metallurgical test work is completed on the samples from this hole.

A second RC rig, which has been delayed due to COVID interruptions, is expected in late April to start infill resource drilling.

Page 5 of 17 ASX: BRX

This announcement has been authorised for release by the Board of Belararox.

## SHAREHOLDER ENQUIRIES

#### **Arvind Misra**

Managing Director Belararox Limited

arvind.misra@belararox.com.au

#### **MEDIA ENQUIRIES**

#### **Dannika Warburton**

Investability +61 401 094 261

dannika@investability.com.au

#### **GENERAL ENQUIRIES**

#### **Belararox Limited**

www.belararox.com.au info@belararox.com.au

#### **About Belararox Limited (ASX: BRX)**

Belararox is a mineral explorer focused on securing and developing resources to meet the surge in demand from the technology, battery and renewable energy markets. Our projects currently include the potential for zinc, copper, gold, silver, nickel and lead resources.

#### **Projects**

Belararox has a 100% interest in the 643 sq.km **Belara Project** located in the Lachlan Fold Belt of New South Wales, where drilling is underway to rapidly deliver a Mineral Resource Estimate in early H2 2022. The Project includes the historic Belara and Native Bee mines that have been drilled to a depth of around 400 vertical metres and have massive sulphide mineralisation showing excellent continuity and containing significant intersections of zinc, copper, silver, lead and gold.

Belararox also has a 100% interest in the 49 sq.km **Bullabulling Project** located in the proven gold-producing Bullabulling goldfield near Coolgardie, Western Australia. The Bullabulling Project surrounds the 3Moz Bullabulling Gold Project and is along strike of the Nepean Nickel mine with 3D geology and prospectively mapping already completed and drill targets generated.

#### Strategy

The Company's initial focus is to deliver an Inferred Resource that is reported in accordance with the JORC Code (2012) over the historic mines at Belara and Native Bee.

The planned exploration programs will determine the potential of the Belara Project to host commercial quantities of mineralisation and timing for the commencement of potential further testing in order to assess the economic viability of Belara.

The first phase of drilling at Belara has commenced. This will deliver a drill density to allow a resource estimation that is prepared in accordance with the JORC Code (2012) as well as geological and metallurgical information. Modern exploration techniques, both geological and geophysical, as well as new 3D geological models and 3D artificial intelligence assisted computer modelling techniques, will be used to develop and prioritise new regional targets, with the aim of having a pipeline of potential resource targets ready for evaluation. A second phase of drilling will explore the potential for extensions and repetitions of massive sulphide mineralisation based on the results of this targeting.

Page 6 of 17 ASX: BRX

In addition, the Company will assess any other opportunities within the region that have a strategic fit.

#### **Forward Looking Statements**

This report contains forward looking statements concerning the projects owned by Belararox Limited. Statements concerning mining reserves and resources and exploration interpretations may also be deemed to be forward looking statements in that they involve estimates based on specific assumptions. Forward-looking statements are not statements of historical fact and actual events and results may differ materially from those described in the forward looking statements as a result of a variety of risks, uncertainties and other factors. Forward looking statements are based on management's beliefs, opinions and estimates as of the dates the forward looking statements are made and no obligation is assumed to update forward looking statements if these beliefs, opinions and estimates should change or to reflect other future developments.

#### **Competent Person's Statement**

The information in this announcement to which this statement is attached relates to Exploration Results and is based on information compiled by Dr Partington. Dr Partington is Managing Director of Kenex Pty Ltd. and is a Competent Person who is a Member of the Australasian Institute of Geoscientists and Australasian Institute of Mining and Metallurgy. Dr Partington has sufficient experience that is relevant to the style of mineralisation and type of deposit under consideration, and to the exploration techniques being used to qualify as a Competent Person as defined in the 2012 Edition of the "Australasian Code for Reporting of Exploration Results, Mineral Resources and Ore Reserves". Dr Partington is a related party of the Company and holds securities in the Company. Dr Partington consents to the inclusion in the report of the matters based on his information in the form and context in which it appears.

Page 7 of 17 ASX: BRX

## JORC Code, 2012 Edition – Table 1

#### **Section 1 Sampling Techniques and Data**

Criteria	JORC Code explanation	Commentary
Sampling techniques	<ul> <li>Nature and quality of sampling (e.g. cut channels, random chips,</li> </ul>	Hole ID BLDD001 Belararox Ltd
	or specific specialised industry standard measurement tools	PQ and HQ sized diamond core samples were collected via diamond rig. Full core
		from massive sulphide intersections will be sent for metallurgy.
	appropriate to the minerals under	Hole IDs B001-B016, Cominco Exploration Pty Ltd
	investigation, such as down hole gamma sondes, or handheld XRF	BQ and NQ sized diamond core samples were collected via diamond drill rig. Sample
	instruments, etc). These examples	of a fall the out and the decrease and account of the control of t
	should not be taken as limiting the	
	broad meaning of sampling.	· '
	Include reference to measures	HQ and NQ sized diamond core samples were collected via diamond drill rig.
	taken to ensure sample representivity and the appropriate	Mineralised core was sawn in half and sampled over 1 m intervals. Samples were crushed and pulverised to nominal -200 mesh and assayed by ALS Orange.
	calibration of any measurement	ci usiled and pulverised to nominal -200 mesh and assayed by ALS Orange.
	tools or systems used.	Hole IDs B020-B022, Aztec Mining
	Aspects of the determination of	One metre percussion samples were collected from the precollars of these holes, a
	mineralisation that are Material t	NQ sized diamond core samples were collected from the diamond tails of B021-B0
	the Public Report.	Samples of sulphide mineralised core from B021 were assayed in 1 m intervals. The
	<ul> <li>In cases where 'industry standard work has been done this would be</li> </ul>	method is not stated.
	relatively simple (e.g. 'reverse	Hole IDs B023-B031, Ironbark Zinc Limited
	circulation drilling was used to	RC samples were collected via a multipurpose rig. RC drillholes were sampled on a
	obtain 1 m samples from which 3	m composite basis using a spear sample. Each single metre of RC material was riffl
	kg was pulverised to produce a 30	split using a rig-mounted cyclone three-tier 75:25 splitter, and samples were
	g charge for fire assay'). In other	collected in plastic bags. 2.5-3.5 kg of sample was obtained by using a 50 mm PVC
	cases more explanation may be required, such as where there is	spear and equal amounts taken from each of the four 1 m bags. Anomalous sampl
	coarse gold that has inherent	were re-split using a portable two-tier 75:25 riffle splitter. In anomalous 4 m samp
	sampling problems. Unusual	all four individual 1 m samples were re-split and assayed.
	commodities or mineralisation	Triple tube NQ sized diamond drill core samples were collected via a multipurpose
	types (e.g. submarine nodules) may warrant disclosure of detaile	rig. Diamond holes were sampled on a 0.5 or 1 m basis. Samples were sawn in half and half the drill core was submitted for assay.
	information.	Hole IDs B032-B034 Ironbark Zinc Limited
		RC and diamond core samples were collected via a multipurpose rig. Sulphide
		mineralised intercepts in core were cut into half metre lengths and sent to ALS for
		assay.
Prilling	Drill type (e.g. core, reverse	Hole ID BLDD001 Belararox Ltd
echniques	circulation, open-hole hammer,	
	rotary air blast, auger, Bangka,	BG Drilling used a Han Jin 16D track mounted rig to drill triple tube PQ and HQ cor- Core was oriented using a Reflex orientation system.
	sonic, etc) and details (e.g. core	
	diameter, triple or standard tube, depth of diamond tails, face-	Hole IDs B001-B016, Cominco Exploration Pty Ltd
	sampling bit or other type,	A Longyear Q-series wireline unit was used to drill BQ and NQ diamond core, using 10 ft core barrel. Core was not oriented.
	whether core is oriented and if so, by what method, etc).	Hole IDs B017-B019, CRA Exploration
		· '
		Pontil Drilling, Dubbo used a Universal 500 top drive truck mounted rig to drill HQ and NQ diamond core. Core was not oriented.
		Hole IDs B020-B022, Aztec Mining
		B020 was drilled percussion to 120 m and was abandoned before drilling a diamon tail. B021 was drilled percussion to 120 m with a diamond tail to 480 m. B022 was drilled percussion to 54 m with a diamond tail to 375.4 m. Core was not oriented.
		Hole IDs B023-B031, Ironbark Zinc Limited
		A UDR 650 multipurpose rig operated by Anderson Drilling was used to drill two RO
		holes at Native Bee and RC holes with NQ triple tube diamond tails at Belara.
		Diamond tails were drilled to a maximum depth of 321.3 m. Core was not oriented

Page 8 of 17 ASX: BRX

Hole IDs B032-B034 Ironbark Zinc Limited

A UDR 650 multi-purpose rig operated by Tylor Drilling Services was used to drill RC precollars and NQ sized diamond core tails. B032 was drilled to 144 m using RC with a

Criteria	JOR	C Code explanation	Commentary
			diamond tail to 440.2 m. B033 and B034 were also drilled with an RC precollar and diamond tail, although the transition depth is not stated. B033 was drilled to 372.5 m and B034 to 495.5 m. The core was not oriented.
Drill sample recovery	•	Method of recording and assessing	Hole ID BLDD001 Belararox Ltd
	•	core and chip sample recoveries and results assessed. Measures taken to maximise sample recovery and ensure	Core recovery was measured between core blocks. Recovery was generally close to 100%. Triple tube coring was used to ensure maximum sample recovery. A relationship between sample recovery and grade has not been assessed.
		representative nature of the samples. Whether a relationship exists between sample recovery and grade and whether sample bias may have occurred due to preferential loss/gain of	Hole IDs B001-B016, Cominco Exploration Pty Ltd
	•		Coring is oblique across the strong cleavage, causing some blockages in the barrel. Short runs were necessary. Core was broken, but well recovered. Occasional sections of soft rock were ground away. A core recovery log was made for each hole, noting recovery percentages and depths of lost core. A relationship between sample recovery and grade has not been assessed.
		fine/coarse material.	Hole IDs B017-B019, CRA Exploration
			Core recovery was measured between core blocks. Recovery was generally close to 100%. A relationship between sample recovery and grade has not been assessed.
			Hole IDs B020-B022, Aztec Mining
			Core and chip recovery is not stated.
			Hole IDs B023-B031, Ironbark Zinc Limited
			Core recovery was measured between core blocks. Triple tubing was used to ensure maximum sample recovery. An average of 98.1% core recovery for all the holes was recorded. A relationship between sample recovery and grade has not been assessed.
			Hole IDs B032-B034 Ironbark Zinc Limited
			Core and chip recovery is not stated.
Logging	•	Whether core and chip samples	Hole ID BLDD001 Belararox Ltd
	have been geologically and geotechnically logged to a level of detail to support appropriate Mineral Resource estimation,	Core was logged by a geologist at centimetre resolution. Logging recorded lithologies, alteration, mineralisation, and structures. RQD was logged qualitatively, and geological logging is qualitative. 100% of the core, 149.47 m was logged.	
		mining studies and metallurgical studies.  Whether logging is qualitative or quantitative in nature. Core (or costean, channel, etc) photography.  The total length and percentage of	Hole IDs B001-B016, Cominco Exploration Pty Ltd
	•		Core was logged by a geologist at 0.1 foot resolution. Logging recorded lithologies, alteration, mineralisation, and structures relative to core axis. Geological logging is considered qualitative. 100 % of the core, 1918 m, was logged.
	•		Hole IDs B017-B019, CRA Exploration
		the relevant intersections logged.	Core was logged by a geologist at centimetre resolution. Logging recorded lithologies, alteration, mineralisation, and structures relative to core axis. Rock quality designators (RQDs) were measured between core blocks. RQD is quantitative and geological logging is qualitative. 100% of the core, 925 m, was logged.
			Hole IDs B020-B022, Aztec Mining
			Percussion samples were logged by a geologist at metre scale, and core was logged at 10 cm resolution. Logging recorded lithologies, alteration, mineralisation, and structures relative to core axis. RQD was logged qualitatively (e.g. solid, fractured, broken, very broken), and geological logging is qualitative. 100% of the percussion samples, 294 m and 100% of the core, 681.4 m, was logged.
			Hole IDs B023-B031, Ironbark Zinc Limited
			Percussion samples were logged by a geologist at metre scale, and core was logged at 10 cm resolution. Logging recorded lithologies, alteration, mineralisation, and structures relative to core axis. RQD is not stated. Geological logging is qualitative. 100% of the RC sample, 1383 m, and 100% of the core, 436.8 m, was logged.
			Hole IDs B032-B034 Ironbark Zinc Limited
		If geological and geotechnical logging was completed, it has not been reported for these holes.	

Page 9 of 17 ASX: BRX

Criteria	JORC Code explanation	Commentary
Sub- sampling techniques and sample preparation	<ul> <li>If core, whether cut or sawn and whether quarter, half or all core taken.</li> <li>If non-core, whether riffled, tube sampled, rotary split, etc and whether sampled wet or dry.</li> <li>For all sample types, the nature, quality and appropriateness of the sample preparation technique.</li> <li>Quality control procedures adopted for all sub-sampling stages to maximise representivity of samples.</li> <li>Measures taken to ensure that the sampling is representative of the in situ material collected, including for instance results for field duplicate/second-half sampling.</li> <li>Whether sample sizes are appropriate to the grain size of the material being sampled.</li> </ul>	The hole was drilled for metallurgical sampling. Full core from the massive sulphide interval will be sent for metallurgical testing. The remainder will stay in storage.  Hole IDs B001-B016, Cominco Exploration Pty Ltd  Sampling was in one to five feet lengths of split BQ core.  Hole IDs B017-B019, CRA Exploration  Mineralised core was sawn in half and sampled over 1 m intervals. Samples were crushed and pulverised to nominal -200 mesh and assayed by ALS Orange.  Hole IDs B020-B022, Aztec Mining  Mineralised core in B021 from 307.9-313.9 was assayed in 1 m intervals. Sample preparation is not stated.  Hole IDs B023-B031, Ironbark Zinc Limited  RC samples were collected via a multipurpose rig. RC drillholes were sampled on a 4 m composite basis using a spear sample. Each single metre of RC material was riffle split using a rig-mounted cyclone three-tier 75:25 splitter, and samples were collected in plastic bags. 2.5-3.5 kg of sample was obtained by using a 50 mm PVC spear and equal amounts taken from each of the four 1 m bags. Anomalous samples were re-split using a portable two-tier 75:25 riffle splitter. In anomalous 4 m samples all four individual 1 m samples were re-split and assayed.  Triple tube NQ sized diamond drill core samples were collected via a multipurpose rig. Diamond holes were sampled on a 0.5 or 1 m basis. Samples were sawn in half and half the drill core was submitted for assay.  Hole IDs B032-B034 Ironbark Zinc Limited  RC samples were collected via multipurpose rig. No RC samples were sent for assay.  Diamond drill core samples were cullected via a multipurpose rig. The size is not stated. Mineralised core samples were cull into half metre lengths and submitted for
Quality of assay data and laboratory tests	<ul> <li>The nature, quality and appropriateness of the assaying and laboratory procedures used and whether the technique is considered partial or total.</li> <li>For geophysical tools, spectrometers, handheld XRF instruments, etc, the parameters used in determining the analysis including instrument make and model, reading times, calibrations factors applied and their derivation, etc.</li> <li>Nature of quality control procedures adopted (e.g. standards, blanks, duplicates, external laboratory checks) and whether acceptable levels of accuracy (i.e. lack of bias) and precision have been established.</li> </ul>	Hole ID BLDD001 Belararox Ltd  The hole was drilled for metallurgical sampling and will not be assayed. Handheld XRF readings were taken on the core using an Olympus Vanta XRF. Three readings per metre were taken on most of the hole, and ten readings per metre were taken on the mineralised interval. Readings for each metre were averaged. 70 second readings were taken. No calibration factors were applied. The instrument performs a calibration check on startup, and readings were taken on blank and standard samples before and after use, and at regular intervals. Blank and standard readings were reviewed to ensure they were in range.  Hole IDs B001-B016, Cominco Exploration Pty Ltd  The core was analysed for Cu, Pb, Zn, Ag, Cd and Bi by unknown methods at an undefined laboratory. There is no mention of quality control procedures.  Hole IDs B017-B019, CRA Exploration  Samples were crushed and pulverised to nominal -200 mesh and assayed by ALS Orange for Cu, Pb, Zn, Ag, Bi, and Cd by AAS following digestion with HCl04 at 220°C (method G001); Sb, Fe and Mn by AAS following digestion with HF/HN03/HCl (method G014); As by hydride generation — AAS following a HCl04 digest (method G004) and for Au using a 50 g charge with a fire assay/AAS finish (method PM209). Controls of local road metal were inserted with drill core batches at a frequency of one per 10-15 samples. Results of control samples indicate that the assays of drill core samples are reliable.  Hole IDs B020-B022, Aztec Mining  The core was analysed for Cu, Pb, Zn, Ag, Au, and As by unknown methods at an undefined laboratory. There is no mention of quality control procedures.  Hole IDs B023-B031, Ironbark Zinc Limited  RC and diamond samples were assayed by ALS Chemex in Orange, NSW. Base metal suite Ag, Al, As, B, Ba, Be, Bi, Ca, Cd, Co, Cr, Cu, Fe, Ga, Hg, K, La, Mg, Mn, Mo, Na, Ni, P, Pb, S, Sb, Sc, Sr, Ti, Ti, U, V, W, Zn, Ag, Pb, Zn by mixed acid digest and ICP-41 with ore grade samples >10,000ppm of Cu, Pb and Zn or >100 ppm Ag then re-assayed

Page 10 of 17 ASX: BRX

Criteria	JORC Code explanation	Commentary
	using method 0G49. Precious metals by mixed acid digest and AA-25 with fire assay for high-grade Au samples.	
		Quality control relied on the internal laboratory quality procedures carried out by ALS which includes the insertion of blanks, duplicates and reference material. The results were used to determine the sample error associated with precision, accuracy and contamination within the laboratory process.
		Hole IDs B032-B034 Ironbark Zinc Limited
		Diamond samples were assayed by ALS Chemex in Orange, NSW. Base metal suite Ag, Al, As, B, Ba, Be, Bi, Ca, Cd, Co, Cr, Cu, Fe, Ga, Hg, K, La, Mg, Mn, Mo, Na, Ni, P, Pb, S, Sb, Sc, Sr, Ti, Tl, U, V, W, Zn, Ag, Pb, Zn by mixed acid digest and ICP-41 with ore grade samples >10,000ppm of Cu, Pb and Zn or >100 ppm Ag then re-assayed using method 0G49. Precious metals by mixed acid digest and AA-25 with fire assay for high-grade Au samples. There is no mention of quality control procedures.
Verification	The verification of significant	Hole ID BLDD001 Belararox Ltd
of sampling and	intersections by either independent or alternative	No verification or adjustments have been made.
assaying	company personnel.	Hole IDs B001-B016, Cominco Exploration Pty Ltd
	<ul> <li>The use of twinned holes.</li> <li>Documentation of primary data,</li> <li>data entry procedures data</li> </ul>	Various companies reassayed intervals of this core (Goldfields, CRA Exploration, Esso. Data was accessed via pdf logs in historic annual reports and manually digitised.
	<ul> <li>data entry procedures, data verification, data storage (physical and electronic) protocols.</li> <li>Discuss any adjustment to assay data.</li> </ul>	Adjustments have been made to the assay data to incorporate all the different companies' assays in one assay file, ensuring maximum coverage and the best quality assays for overlapping intervals were represented. Files with the original assays are preserved.
		Hole IDs B017-B019, CRA Exploration
		No verification or adjustments have been made.
		Hole IDs B020-B022, Aztec Mining
		No verification or adjustments have been made.
		Hole IDs B023-B031, Ironbark Zinc Limited
		Ravensgate reviewed the results of the laboratory quality results for Ironbark, but did not carry out any verification of sampling tests. No adjustments have been made.
		Hole IDs B032-B034 Ironbark Zinc Limited
		No verification or adjustments have been made.
Location of	Accuracy and quality of surveys	Hole ID BLDD001 Belararox Ltd
data points	used to locate drill holes (collar and down-hole surveys), trenches, mine workings and other locations used in Mineral Resource estimation.  Specification of the grid system used.  Quality and adequacy of topographic control.	The collar has been surveyed using a handheld GPS using grid system GDA94 MGA55, and downhole surveys were taken using a Reflex north seeking gyro. Topographic control is from a DTM produced during a magnetic survey. All collars will be accurately located by a surveyor after the program.
		Hole IDs B001-B016, Cominco Exploration Pty Ltd
		Collar locations are reported from NSW state records. Original locations are reported in local grid coordinates. These have been translated to GDA94 MGA55. Topographic control is from a DTM produced during a magnetic survey. Downhole surveys were recorded at approximate 30 m intervals.
		Hole IDs B017-B019, CRA Exploration
		Original locations are reported in AMG and local grid coordinates. These have been translated to GDA94 MGA55. Topographic control is from a DTM produced during a magnetic survey. Downhole surveys were recorded at 15 m intervals.
		Hole IDs B020-B022, Aztec Mining
		Collar locations are reported from NSW state records. Original locations are reported in local grid coordinates. These have been translated to GDA94 MGA55. Topographic control is from a DTM produced during a magnetic survey. Downhole surveys by single shot camera readings were recorded at 10 to 170 m intervals.
		Hole IDs B023-B031, Ironbark Zinc Limited
		Collar positions were taken using hand-held GPS instruments in GDA94 MGA55.  Topographic control is from a DTM produced during a magnetic survey. Downhole surveys were recorded at 5 m intervals, the method is not stated.

Page 11 of 17 ASX: BRX

Criteria	JORC Code explanation	Commentary
		Hole IDs B032-B034 Ironbark Zinc Limited
		Collar positions were taken using hand-held GPS instruments in GDA94 MGA55. Topographic control is from a DTM produced during a magnetic survey. Downhole surveys were recorded at 5 to 206 m intervals using a single shot Reflex camera.
Data • Data spacing for reporting of	Hole ID BLDD001 Belararox Ltd	
spacing and distribution	distribution  • Whether the data spacing and distribution is sufficient to establish the degree of geological and grade continuity appropriate for the Mineral Resource and Ore Reserve estimation procedure(s)	This is the first hole of the program; data spacing is not yet sufficient for resource estimation.
		Hole IDs B001-B016, Cominco Exploration Pty Ltd
		Data spacing is not yet sufficient for resource estimation.
		Hole IDs B017-B019, CRA Exploration
	<ul><li>and classifications applied.</li><li>Whether sample compositing has</li></ul>	Data spacing is not yet sufficient for resource estimation.
	been applied.	Hole IDs B020-B022, Aztec Mining
		Data spacing is not yet sufficient for resource estimation.
		Hole IDs B023-B031, Ironbark Zinc Limited
		Drillhole spacing of all historic holes is roughly 50 m along strike and relatively evenly spaced. Data spacing was considered sufficient for Ravensgate to estimate an Inferred Resource in accordance with the JORC Code (2004) in 2007. Ravensgate composited samples using a 1 m sample interval to provide a consistent sample length.
		Hole IDs B032-B034 Ironbark Zinc Limited
		Drillhole spacing of all historic holes is roughly 50 m along strike and relatively evenly spaced. Data spacing was considered sufficient for Ravensgate to estimate an Inferred Resource in accordance with the JORC Code (2004) in 2007. Ravensgate composited samples using a 1 m sample interval to provide a consistent sample length.
Orientation	Whether the orientation of	Hole ID BLDD001 Belararox Ltd
of data in relation to geological structure	sampling achieves unbiased sampling of possible structures and the extent to which this is known, considering the deposit type.  • If the relationship between the	The mineralisation is interpreted to be steeply east dipping, and the holes were drilled to the west. The drilling is roughly perpendicular in plan view and around 30° to the dominant orientation of mineralisation. The mineralisation intersection will be greater than true width. The hole was oriented this way to produce a larger sample for metallurgical testing.
	drilling orientation and the	Hole IDs B001-B016, Cominco Exploration Pty Ltd
	orientation of key mineralised structures is considered to have introduced a sampling bias, this should be assessed and reported if material.	The mineralisation is interpreted to be steeply east dipping, and the holes were drilled to the west. The drilling is roughly perpendicular in plan view and around 40-55° to the dominant orientation of mineralisation. There is no apparent bias in the drilling orientations used.
		Hole IDs B017-B019, CRA Exploration
		The mineralisation is interpreted to be steeply east dipping, and the holes were drilled to the west. The drilling is roughly perpendicular in plan view and around 40-55° to the dominant orientation of mineralisation. There is no apparent bias in the drilling orientations used.
		Hole IDs B020-B022, Aztec Mining
		The mineralisation is interpreted to be steeply east dipping, and the holes were drilled to the west. The drilling is roughly perpendicular in plan view and around 40-55° to the dominant orientation of mineralisation. There is no apparent bias in the drilling orientations used.
		Hole IDs B023-B031, Ironbark Zinc Limited
		The mineralisation is interpreted to be steeply east dipping, and the holes were drilled to the west. The drilling is roughly perpendicular in plan view and around 40-55° to the dominant orientation of mineralisation. There is no apparent bias in the drilling orientations used.
		Hole IDs B032-B034 Ironbark Zinc Limited
		The mineralisation is interpreted to be steeply east dipping, and the holes were drilled to the west. The drilling is roughly perpendicular in plan view and around 40-55° to the dominant orientation of mineralisation. There is no apparent bias in the

Page 12 of 17 ASX: BRX

Criteria	JORC Code explanation	Commentary
		drilling orientations used.
Sample • The measures taken to ensur sample security.	The measures taken to ensure	Hole ID BLDD001 Belararox Ltd
	sample security.	The core is safely stored on site. When processing is complete it will be transported to and stored at a secure location in Orange.
		Hole IDs B001-B016, Cominco Exploration Pty Ltd
		Not stated.
		Hole IDs B017-B019, CRA Exploration
		Not stated.
		Hole IDs B020-B022, Aztec Mining
		Not stated.
		Hole IDs B023-B031, Ironbark Zinc Limited
		Samples were bagged and tagged by Ironbark and collected on site by Southern Cross Technical Field Service personnel (SCTFS) who delivered them to ALS. At all times the samples were either in the custody of Ironbark staff on site, or within the locked compound in Orange operated by Ironbark contractors/SCTFS until submission to the laboratory. Confirmation and work order data was then sent to Ironbark and samples processed. No record or data/bookkeeping errors were noted during the programme.
		Hole IDs B032-B034 Ironbark Zinc Limited
		Not stated.
Audits or	The results of any audits or	Hole ID BLDD001 Belararox Ltd
reviews	reviews of sampling techniques and data.	No audits or reviews have been done on sampling techniques and data from this hole.
		Hole IDs B001-B016, Cominco Exploration Pty Ltd
		Not stated.
		Hole IDs B017-B019, CRA Exploration
		Not stated.
		Hole IDs B020-B022, Aztec Mining
		Not stated.
		Hole IDs B023-B031, Ironbark Zinc Limited
		Sampling techniques were reviewed by Ravensgate when estimating the Inferred Resource in 2007. They were considered fit for purpose.
		Hole IDs B032-B034 Ironbark Zinc Limited
		Not stated.

### Section 2 Reporting of Exploration Results

(Criteria listed in the preceding section also apply to this section.)

Criteria	JORC Code explanation	Commentary
Mineral tenement and land tenure status	<ul> <li>Type, reference name/number, location and ownership including agreements or material issues with third parties such as joint ventures, partnerships, overriding royalties, native title interests, historical sites, wilderness or national park and environmental settings.</li> <li>The security of the tenure held at the time of reporting along with any known impediments to obtaining a licence to operate in the area.</li> </ul>	<ul> <li>EL 9184 'Belara' EPM 26499 is located west of Goolma, NSW, and is held 100% by Belararox Ltd.</li> <li>No known impediments.</li> </ul>

Page 13 of 17 ASX: BRX

#### Criteria JORC Code explanation

## Exploration done by other parties

 Acknowledgment and appraisal of exploration by other parties.

#### **Commentary**

EL 9184 hosts the historic Belara and Native Bee mines. These were discovered pre-1875 and were worked intermittently until 1908, where the ore was primarily extracted from the Cu-rich supergene zone. During the life of the mine, Belara produced ~260 t of metallic Cu from 8,000 t of ore. The workings had a recorded maximum vertical depth of 60 m, with drives on three levels. The width of the lodes varied from 0.5 m to 3 m and had reported average mining grades of up to 3% to 5% Cu, 2.0 g/t Au to 4.5 g/t Au, and 2 oz Ag to 3 oz Ag. At the time, mining did not produce Zn or Pb from the ore, although these elements were known to be present. The surface workings at Belara are present over at least 500 m, with stope production over 100 m deep. The underground levels show a dip of 75° to the east, and the strike is about 340° magnetic, parallel with both the cleavage and regional bedding (Global Mineral Resources, 2011). At Native Bee, the lode was mined from four shafts and three levels over a length of 137 m, and to a depth of 27 m. The lode widths were reported to vary between 1 m and 6 m. Native Bee yielded ~25 t of metallic Cu from 500 t of ore. No further production is recorded for either Belara or Native Bee after 1908.

Belara and Native Bee prospects were explored by Cominco Exploration Pty Ltd during the late 1960's. The company conducted regional mapping, soil sampling, and ground magnetic surveys prior to diamond drilling at Belara. Four of the six holes initially drilled intersected mineralisation, and while these were insufficient to outline the ore zone, widening of mineralisation at depth was indicated. Subsequent drilling suggested the strike length to be approximately 600m, and the width to be variable but averaging 6 metres. Neither the depth of the lode nor the continuation of sulphide mineralisation between the Belara and Native Bee prospects was established.

Carpentaria Exploration Company Pty Ltd explored between 1984 and 1986 for large tonnage bulk mineable gold deposits present in igneous rocks. Soil sampling, rock chip sampling and stream sediment sampling were carried out, as well as a regional gravity survey. Although anomalous rock chip samples were obtained in areas adjacent to the Belara and Native Bee workings, no mineralised areas of economic value were identified.

From 1987 to 1990 International Mining Corporation Pty Ltd undertook exploration in the area. Initially, the company reexamined the work of earlier explorers, including core re-logging. Rock chip sampling was undertaken and from these results, only Belara was deemed prospective for gold. Later, in response to strong base metal prices at the time, the company undertook a programme of geological mapping, geochemical interpretation and geophysical surveys. From 1990, the company entered into a farm-in agreement with CRA Exploration Pty Ltd, and the exploration was expanded to include three diamond drill holes. The best intersection from the first hole drilled (to the north of Native Bee) was 3m @ 0.2% Zn, while the second hole (beneath Belara workings) intersected mineralisation between 265 and 280m, the best of which was 4m @ 0.3% Zn. In the period 1993-1994, Aztec Exploration Ltd conducted a comprehensive review of previous exploration work and identified new drilling targets. The best intersection was 6m @6.9% Zn, 2.5% Pb, 8.3% Ag, 0.6%Cu and 0.46g/t Au from a depth of 308 metres. Aztec concluded that a wide-scale hydrothermal system, and therefore mineralisation at depth, existed.

Geology

Deposit type, geological setting and style of mineralisation.

The Belara prospect occurs within a sequence of Silurian quartz-muscovite-albite phyllites and schists that overlie dacitic volcanics near the top of the Chesleigh Formation. Within the phyllites, there are two coarse-grained marker horizons. The mineralisation that has been discovered occurs between these units, which are described as: (1) a coarse-grained unit containing quartz phenocrysts that is 1.5 m thick; and (2) a 3 m

Page 14 of 17 ASX: BRX

#### Criteria **JORC Code explanation Commentary** thick coarse-grained quartz-feldspar rock with phenocrysts of both of these minerals. A gossan outcrops along the line of the historic workings at Belara. It is a coarse boxwork of dark brown ironstone that contains approximately 50% red-brown, orange, and yellow iron and copper oxides. The rocks to the east of the Belara lode are composed of greywackes with minor conglomerate layers and fine-grained argillite bands. The greywackes are very acidic in composition and are interpreted to be reworked acid volcanic quartz-feldspar porphyries. Structurally, the mineralisation at Belara occurs in a very linear striking sequence of rocks. No evidence of local-scale folding has been reported in the area, although open to moderately tight folding is observed locally. The Belara prospect occurs on the eastern limb of a north-northwest striking, south-plunging, possibly overturned antiform (Glencoe Anticline). Previous explorers report that determining the structural framework was hindered by the strong cleavage that has been superimposed on all rocks in the region, which overprints most of the earlier structural features. The mineralisation at Belara occurs within a lithological sequence that is typical of Iberian-type VAMS mineral systems. Interpretation of drill core indicates that the Belara lode consists of massive and disseminated pyrrhotite-chalcopyrite mineralisation with an upper zone that is enriched in galena and sphalerite. The lode is conformable with the strong regional cleavage. However, it is noted that this cleavage is parallel to the sedimentary bedding in the argillite wherever it has been preserved. Drill hole A summary of all information material to See Table 1 in ASX announcement of 31 January 2022. Information the understanding of the exploration results including a tabulation of the following information for all Material drill holes: easting and northing of the drill hole elevation or RL (Reduced Level elevation above sea level in metres) of the drill hole collar dip and azimuth of the hole down hole length and interception depth

#### Data aggregation methods

 In reporting Exploration Results, weighting averaging techniques, maximum and/or minimum grade truncations (e.g. cutting of high grades) and cut-off grades are usually Material and should be stated.

If the exclusion of this information is justified on the basis that the information is not Material and this exclusion does not detract from the understanding of the report, the Competent Person should clearly

hole length.

explain why this is the case.

- Where aggregate intercepts incorporate short lengths of high grade results and longer lengths of low grade results, the procedure used for such aggregation should be stated and some typical examples of such aggregations should be shown in detail.
- The assumptions used for any reporting of metal equivalent values should be clearly stated.

#### Historic Hole IDs B001-B034

- Intervals were composited in Micromine, using a weighted average technique at a 1.0% Zinc equivalent cut off, allowing 3 m of internal dilution and a 1 m minimum width (Table 2 ASX announcement of 31 January 2022).
- The zinc equivalent was used to choose the relevant intersections but is not reported as the metallurgy of the massive sulphide mineralisation is not well understood. The zinc metal equivalent was calculated using the individual metal results listed using the LME 3 months metal prices, which include Zinc USD 3,600/t, Copper USD 9,900/t, Lead USD 2,300/t, Silver USD \$24.5/oz and Gold USD \$1,840/oz. The zinc equivalent grade was calculated using the following formula: zinc metal equivalent = ((zinc assay\*zinc price)+(copper assay\*copper price)+(lead assay\* lead price)+(silver assay\*silver price)+(gold assay\*gold price))/zinc price. The metallurgical recoveries and payability of the massive sulphide mineralisation is assumed from other volcanic-associated massive sulphide deposits in NSW based on a scoping study, which is not publicly reported, submitted to the NSW government in 2014. Detailed metallurgy is required to confirm the assumptions used in the scoping study, which is planned to start in the first quarter of 2022.

Page 15 of 17 ASX: BRX

Criteria	JORC Code explanation	Commentary
Relationship between mineralisation widths and intercept lengths	<ul> <li>These relationships are particularly important in the reporting of Exploration Results.</li> <li>If the geometry of the mineralisation with respect to the drill hole angle is known, its nature should be reported.</li> <li>If it is not known and only the down hole lengths are reported, there should be a clear statement to this effect (e.g. 'down hole length, true width not known').</li> </ul>	<ul> <li>Hole ID BLDD001 Belararox Ltd</li> <li>The massive sulphide orientation is 75/100°, while the drillhole was 80/260° with a lift of 4°. The mineralisation intersection will be greater than true width. The hole was oriented this way to produce a larger sample for metallurgical testing.</li> <li>Historic Hole IDs B001-B034</li> <li>The massive sulphide orientation is 75/100°, while the drillholes were 60/270° with a lift of 10-20°. This means the drillholes are close to perpendicular to the mean massive sulphide direction, and true widths are close to intercept lengths. This will vary on an individual basis, and further geological modelling is required before reporting true widths of the massive sulphide.</li> </ul>
Diagrams	<ul> <li>Appropriate maps and sections (with scales) and tabulations of intercepts should be included for any significant discovery being reported These should include, but not be limited to a plan view of drill hole collar locations and</li> <li>appropriate sectional views.</li> </ul>	See Figures 1 to 5 in main text.
Balanced reporting	<ul> <li>Where comprehensive reporting of all Exploration Results is not practicable, representative reporting of both low and high grades and/or widths should be practiced to avoid misleading reporting of Exploration Results.</li> </ul>	<ul> <li>Results from BLDD001 have been fairly represented.</li> <li>All historic drill holes with assays have been included and significant intercepts have been fairly represented.</li> </ul>
Other substantive exploration data	Other exploration data, if meaningful and material, should be reported including (but not limited to): geological observations; geophysical survey results; geochemical survey results; bulk samples – size and method of treatment; metallurgical test results; bulk density, groundwater, geotechnical and rock characteristics; potential deleterious or contaminating substances.	A gradient array survey was carried out by Planetary Geophysics, using an Elrec Pro 10 Channel Receiver that was used to measure conductivity and chargeability and a GDD TX4 5000W transmitter that was used for current injection. The survey comprised four gradient array IP blocks, consisting of an average of nine lines per block, resulting in a total coverage of 36 receiver lines. This set up allowed for a total of 1,109 data acquisition points. Both conductivity and chargeability data from the survey mapped the extent of the known massive sulphide mineralisation intersected in the historic drilling at the Belara mine. The gradient array chargeability data is highly effective at mapping the known massive sulphide intersections in the drilling at both historic mines. The gradient array conductivity data also maps the massive sulphide mineralisation at the Belara mine but appears to be less effective in mapping the known massive sulphide mineralisation at the Native Bee mine, which may be due to the massive sulphide mineralisation there being narrower and less extensive. Highly prospective chargeability and conductivity anomalies occur immediately along strike from the known mineralisation mapped at the Belara and Native Bee historic mines, suggesting extensions to the known mineralisation have not yet been drill tested. There is a 200m target immediately to the north of the Belara mine and a 150m target to the north of the Native Bee mine that have not been drill tested. The most important discovery is a new target that has been mapped to the south of the Native Bee mine, which has similar high conductivity and chargeability values as those over the Belara mine massive sulphide mineralisation. This anomaly is around 1,000m long, compared to the 700m long anomaly at the Belara mine and has not been drill tested to date.
		A ground gravity survey was carried out by Daishsat Geodetic Surveyors, with a total of 3,043 new stations collected. Stations were spaced at 10m and 20m along 40m and 80m spaced lines. Scintrex CG-5 Autograv gravity meters were used for gravity data acquisition and base station control. Leica GX1230 differential GNSS receivers operating in Real Time Kinematic (RTK) mode were used for gravity station positional acquisition. The results from the high-resolution gravity survey map similar anomalies to the gradient array chargeability and conductivity data and is an

Page 16 of 17 ASX: BRX

Criteria	JORC Code explanation	Commentary
		independent dataset that confirms the interpretation of the results from the chargeability and conductivity. The unfiltered gravity data maps the known massive sulphide intersections in the drilling at both historic mines, which appear as weak anomalies compared to the highly anomalous gravity data to the east. When a 1VD filter is applied, the gravity anomalies at the Belara and Native Bee mines become clearer but are still influenced by the gravity high to the east. Because the gravity data provide relative measures of the density of the underlying rocks it is possible to model the data to map specific property contrasts between rock types. The gravity data were modelled to reduce the influence of the gravity data to the east, which is related to regional scale deep features mapped by regional scale gravity data. These features are not related to the near surface prospect scale geology that hosts the massive sulphide mineralisation at Belara. A forward model of the Belara mineralisation using a simplified model incorporating the measured density contrasts and different body geometries suggests that any gravity response greater than 0.02 mGals could represent massive sulphides. Consequently, the gravity data were filtered to remove the long wavelength components and highlight only discrete gravity highs of the right amplitude (> 0.02 mGals), mapping potential sulphide mineralisation. The gravity maps similar anomalies to the chargeability and conductivity anomalies reported in the in the ASX announcement of 23 March, 2022, confirming extensions to the known mineralisation have not yet been drill tested. The important new target in the south is also confirmed by the gravity modelling but is longer up to 1,300m long compared to the 1,000m long conductivity and chargeability anomaly and importantly is open to the south with the gravity values increasing in this direction.
Further work	<ul> <li>The nature and scale of planned further work (e.g. tests for lateral extensions or depth extensions or large-scale step-out drilling).</li> <li>Diagrams clearly highlighting the areas of possible extensions, including the main geological interpretations and future drilling areas, provided this information is not commercially sensitive.</li> </ul>	<ul> <li>Start resource drilling of the Belara and Native Bee resource areas, with 29 RC and 3 diamond holes planned for a total of 5,439 m.</li> <li>Detailed targeting to prioritise drill targets will be completed using machine learning techniques that will allow all current datasets over the survey area, including historic soil geochemistry, magnetic data, radiometric data, gravity data, conductivity data and chargeability data to be combined statistically to produce a map of prioritised targets that can be objectively selected for follow up drill testing and resource development drilling.</li> <li>Complete DTM and LIDAR data acquisition to help map the mine scale stratigraphy and structure.</li> <li>Continue detailed 3D stratigraphic geology and structural mapping over the mine areas.</li> </ul>

Page 17 of 17 ASX: BRX